Towards a Unified Model of Outdoor and Indoor Spaces

Sari Haj Hussein, Hua Lu, Torben Bach Pedersen

Department of Computer Science Aalborg University

2012-11-07

▲ロ ▶ ▲周 ▶ ▲ 国 ▶ ▲ 国 ▶ ● の Q @

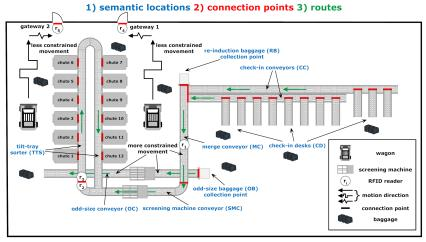






a unified oi-space model

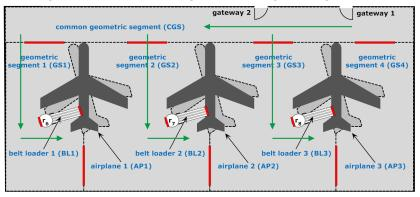
▲□▶ ▲圖▶ ▲臣▶ ▲臣▶ 三臣 - のへ⊙



hall space plan

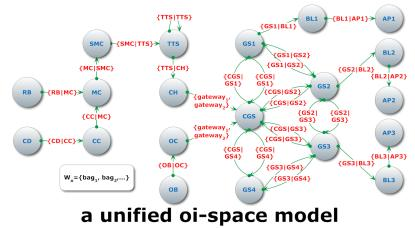
◆□ ▶ ◆□ ▶ ◆ 臣 ▶ ◆ 臣 ▶ ○ 臣 ○ のへで

1) semantic locations 2) connection points 3) routes

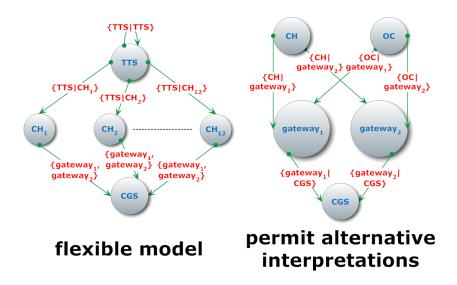


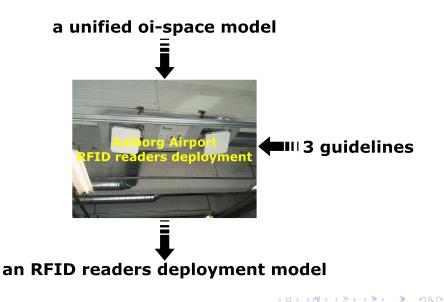
apron space plan

1) semantic locations 2) connection points 3) routes

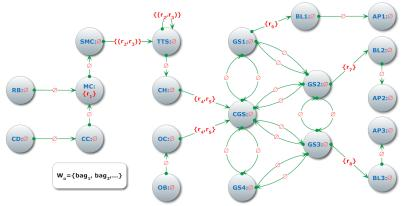


・ロト・日本・日本・日本・日本・日本





1) semantic locations 2) coverage weights 3) routes



an RFID readers deployment model

◆□▶ ◆□▶ ◆目▶ ◆目▶ 目 のへぐ

Thank You!

▲□▶ ▲□▶ ▲ 三▶ ▲ 三▶ 三三 - のへぐ